

## **Land For Sale**

ACREAGE:

**LOCATION:** 

134 Acres, m/l

**Johnson County, IA** 



#### **Property** Key Features

- Norma Lee Hodges Estate Farm
- 53.4 CSR2 on the Cropland
- Nice Johnson County Farm with Beautiful Views

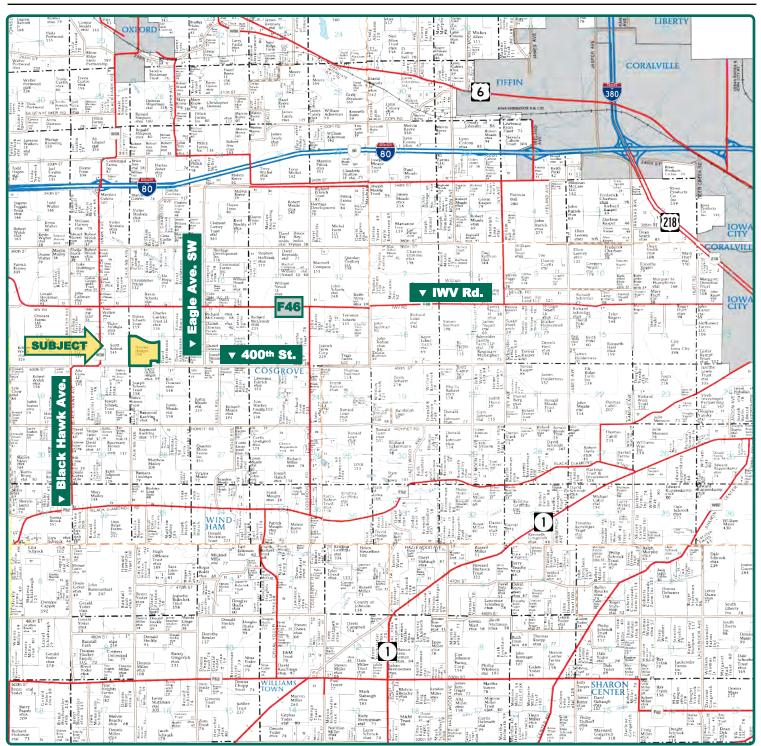
Troy Louwagie, ALC Licensed in IA & IL TroyL@Hertz.ag

319-895-8858 102 Palisades Road & Hwy. 1 Mount Vernon, IA 52314 www.Hertz.ag



## Plat Map

134 Acres, m/l, Johnson County, IA



Map reproduced with permission of Farm & Home Publishers, Ltd.



## **Aerial Photo**

134 Acres



Total Acres: 134.00
Crop Acres: 126.36
Corn Base Acres: 60.65\*
Bean Base Acres: 31.59\*
Soil Productivity: 53.4 CSR2

## Property Information 134 Acres, m/l

#### Location

From Interstate 80 - Oxford Exit (Exit 230): 3 miles south on Black Hawk Avenue and ½ mile east on 400th Street. Property is located on the north side of the road.

From Iowa City: 10 miles west on IWV Road (County Road F46), 1 mile south on Black Hawk Avenue and ½ mile east on 400th Street. Property is located on the north side of the road.

#### **Legal Description**

That part of the SW<sup>1</sup>/<sub>4</sub> of Section 16, Township 79 North, Range 8 West of the 5th P.M., Johnson County, Iowa.

#### **Price & Terms**

#### **Price Reduced!**

- <del>\$792,000</del> \$737,000
- \$6,000/acre \$5,500/acre
- 10% down upon acceptance of offer; balance due in cash at closing

#### Possession

Negotiable

#### **Real Estate Tax - Estimated**

Taxes Payable 2018 - 2019\*: \$2,795.00 Net Taxable Acres\*: 133.11 Tax per Net Taxable Acre\*: \$21.00 \*Taxes are estimated due to survey of the property.

#### **FSA Data - Estimated**

Part of Farm Number 5860, Tract 320 Crop Acres: 126.36 Corn Base Acres\*: 60.65 Corn PLC Yield: 161 Bu. Bean Base Acres\*: 31.59 Bean PLC Yield: 50 Bu.

\*Bases are estimated pending survey of property. The Johnson County FSA office will determine the final bases.

#### **Soil Types/Productivity**

Primary soils are Ladoga, Gara, and Fayette. CSR2 on the FSA crop acres is 53.4 per 2018 AgriData, Inc. See soil map for detail.

#### **Land Description**

Gently rolling.

#### **Comments**

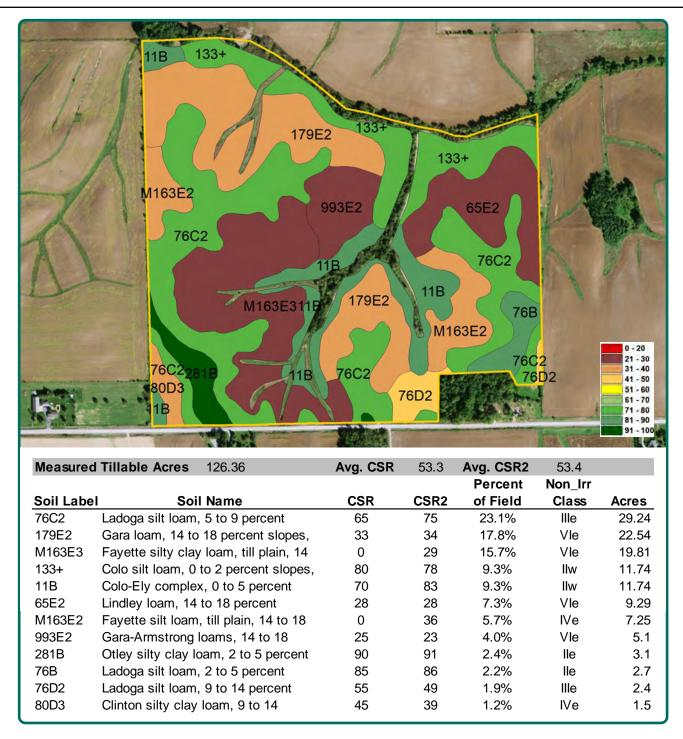
This is a nice Johnson County farm that has been well-cared-for. This would make a nice building site with a potential for a pond.

Troy Louwagie, ALC Licensed in IA & IL TroyL@Hertz.ag



## Soil Map

134 Acres



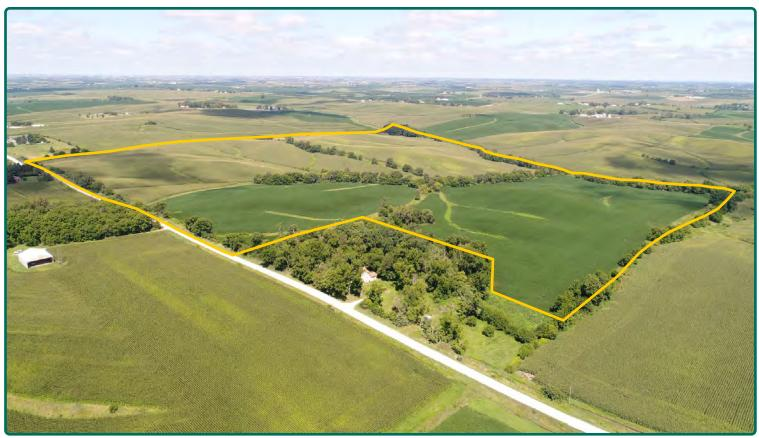
The information gathered for this brochure is from sources deemed reliable, but cannot be guaranteed by Hertz Real Estate Services or its staff. All acres are considered more or less, unless otherwise stated. All property boundaries are approximate.



# **Property Photos**









### **Make the Most of Your Farmland Investment**

- Real Estate Sales and Auctions
- Professional Buyer Representation
- Professional Farm Management
- Certified Farm Appraisals