

## **Land For Sale**

**ACREAGE:** 

**LOCATION:** 

75.65 Acres, m/l

Adair County, IA



#### **Property** Key Features

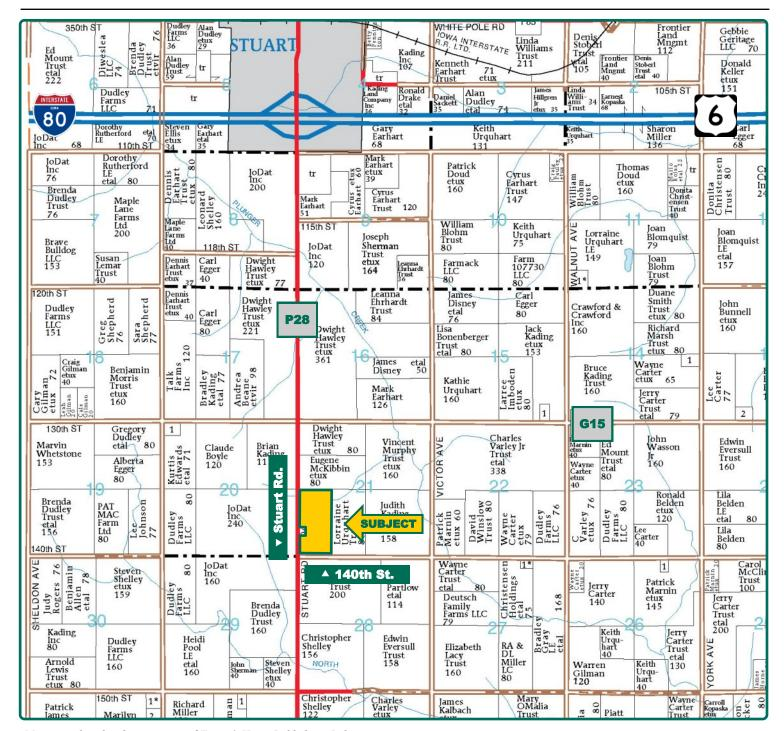
- 2½ Miles South of Stuart Along a Hard-Surfaced Road
- 54.09 FSA/Eff Crop Acres with a 78.1 CSR2
- Nice Mix of Cropland and Pasture Acres

Matt Vegter Licensed in IA MattV@Hertz.ag **515-382-1500** 415 S.11th St./ PO Box 500 Nevada, IA 50201-0500 www.Hertz.ag



## **Plat Map**

#### Lincoln Township, Adair County, IA



Map reproduced with permission of Farm & Home Publishers, Ltd.



## **Aerial Photo**

75.65 Acres



FSA/Eff. Crop Acres: 54.09
Corn Base Acres: 29.80
Bean Base Acres: 20.00
Soil Productivity: 78.10 CSR2

## **Property Information** 75.65 Acres, m/l

#### Location

From Stuart: Go south on Co. Rd. P28 (Stuart Rd.). Property is  $2\frac{1}{2}$  miles south on the east side of the road.

#### **Legal Description**

W½ SW¼, except acreage, Section 21, Township 77 North, Range 30 West of the 5th P.M. (Lincoln Township)

#### **Price & Terms**

- \$510,637.50
- \$6,750/acre
- 10% down upon acceptance of offer; balance due in cash at closing

#### **Possession**

As agreed upon

#### **Real Estate Tax**

Taxes Payable 2019 - 2020: \$2,022 Net Taxable Acres: 75.65 Tax per Net Taxable Acre: \$26.73

#### **FSA Data**

Farm Number 6067, Tract 2345 FSA/Eff. Crop Acres: 54.09 Corn Base Acres: 29.80 Corn PLC Yield: 141 Bu. Bean Base Acres: 20.00 Bean PLC Yield: 50 Bu.

#### **Soil Types/Productivity**

Primary soils are Sharpsburg, Macksburg and Lamoni. CSR2 on the FSA/Eff. crop acres is 78.10. See soil map for detail.

#### **Land Description**

Gently to moderately sloping

#### **Buildings/Improvements**

None

#### **Drainage**

Natural

#### **Water & Well Information**

None known

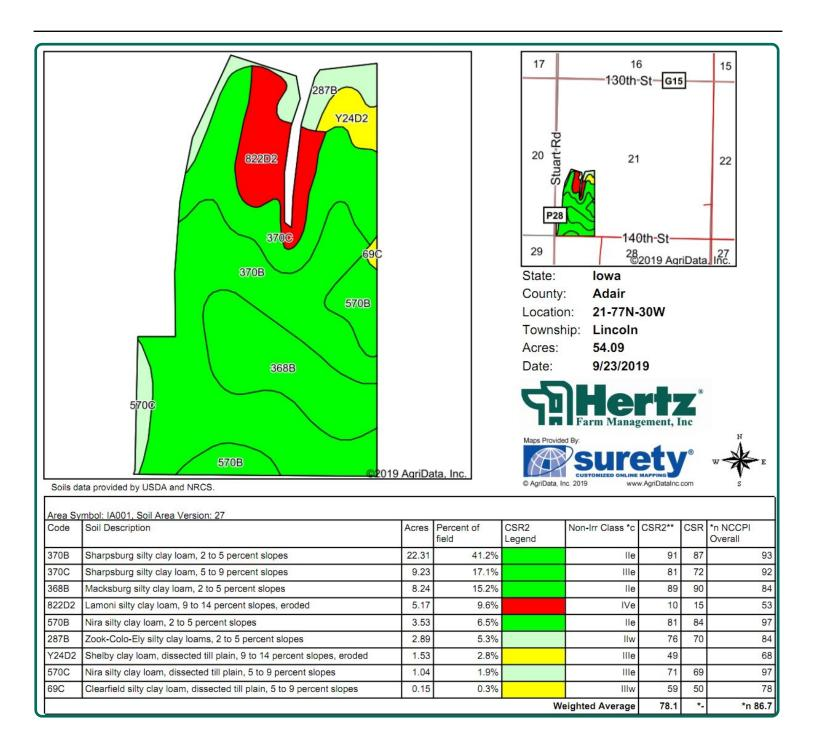
#### **Comments**

Nice mix of pasture and tillable acres on this Adair County farm.



## Soil Map

54.09 FSA/Eff. Crop Acres



The information gathered for this brochure is from sources deemed reliable, but cannot be guaranteed by Hertz Real Estate Services or its staff. All acres are considered more or less, unless otherwise stated. All property boundaries are approximate.

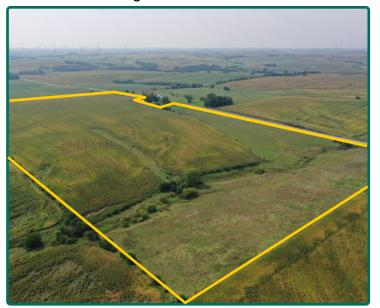


# **Property Photos**

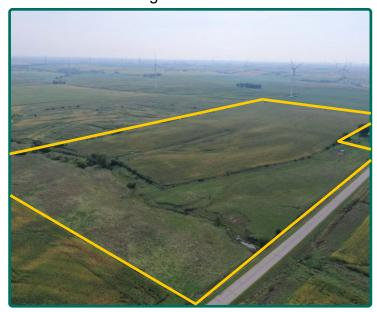
#### **Southwest Looking Northeast**



Northeast Looking Southwest



Northwest Looking Southeast





### **Make the Most of Your Farmland Investment**

- Real Estate Sales and Auctions
- Professional Buyer Representation
- Professional Farm Management
- Certified Farm Appraisals