

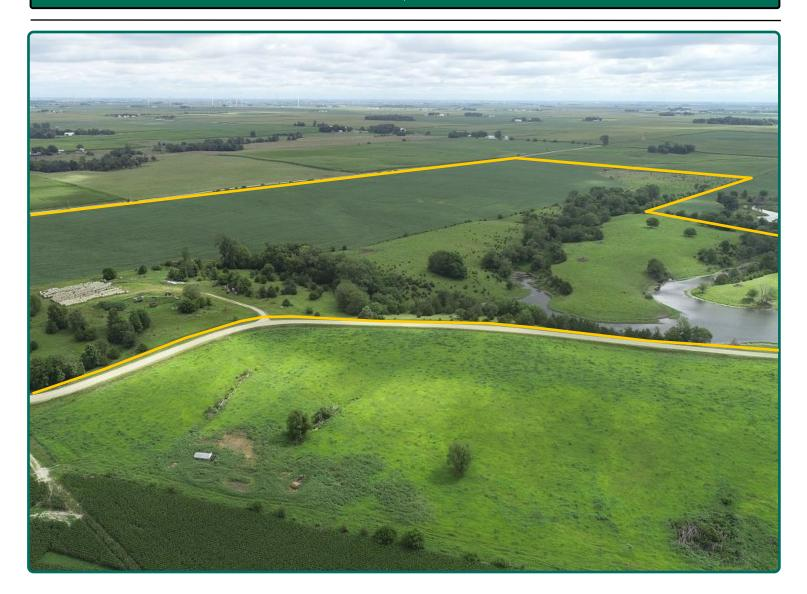
## **Land For Sale**

**ACREAGE:** 

**LOCATION:** 

149.00 Acres, m/l

**Greene County, IA** 



#### **Property** Key Features

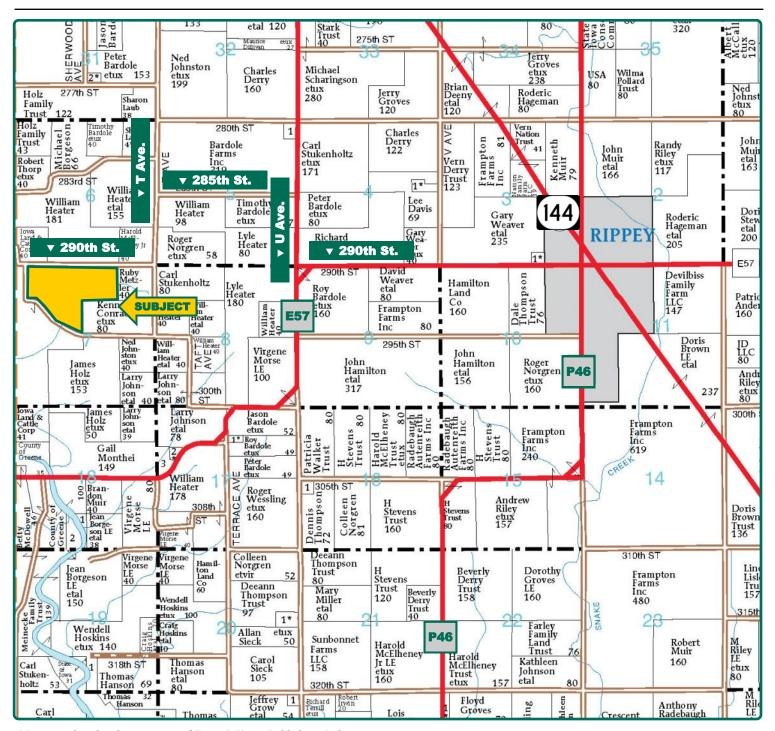
- Located 3 Miles West of Rippey
- 71.75 FSA/Eff. Crop Acres with an 81.1 CSR2
- Great, Mixed-Use Farm in Southeast Greene County

Kyle Hansen, ALC Licensed in IA & MO KyleH@Hertz.ag **515-382-1500** 415 S.11th St./ PO Box 500 Nevada, IA 50201-0500 www.Hertz.ag



## Plat Map

#### Washington Township, Greene County, IA



Map reproduced with permission of Farm & Home Publishers, Ltd.



## **Aerial Photo**

149.00 Acres



FSA/Eff. Crop Acres: 71.75
Corn Base Acres: 40.39\*
Bean Base Acres: 21.81\*
Soil Productivity: 81.10 CSR2
\*FSA/Eff. Base Acres are estimated.

## Property Information 149.00 Acres, m/l

#### Location

From Rippey: head west on 290th St. for 2 miles, then north on U Ave. for ½ mile, then west on 285th St. for 1 mile, then south on T Ave. for ½ mile, then west on 290th St. Farm is on the south side of the road.

#### **Legal Description**

NW Frl<sup>1</sup>/<sub>4</sub>, lying east of road, NW Frl<sup>1</sup>/<sub>4</sub> NE<sup>1</sup>/<sub>4</sub>, Section 7, Township 82 North, Range 29 West of the 5th P.M. (Washington Township)

#### **Possession**

As agreed upon, subject to existing lease.

## Price & Terms Price Reduced

- \$869,000 \$808,170
- \$5,832.21/acre \$5,423.96/acre
- 10% down upon acceptance of offer; balance due in cash at closing

#### Real Estate Tax

Taxes Payable 2019 - 2020: \$3,080.55\* Net Taxable Acres: 137.74\* Tax per Net Taxable Acre: \$22.36 \*Taxes estimated pending survey of property. Greene County Assessor will determine final tax figures.

#### **Soil Types/Productivity**

Primary soils are Lester, Le Sueur and Webster. CSR2 on the FSA/Eff. crop acres is 81.10. See soil map for detail.

#### **Land Description**

Level to moderately sloping

#### **FSA Data**

Part of Farm Number 3421, Tract 2615 FSA/Eff. Crop Acres: 71.75 Corn Base Acres: 40.39\*

Corn PLC Yield: 129 Bu. Bean Base Acres: 21.81\* Bean PLC Yield: 34 Bu.

\*FSA/Eff. Base Acres are estimated pending reconstitution of farm by the Green County FSA office.

#### **Drainage**

Natural, plus some limited, private tile. No maps available.

#### **Comments**

Mixed-use farm with tillable land, pasture land and a great lake.

Kyle Hansen, ALC Licensed in IA & MO KyleH@Hertz.ag



## Soil Map

91

81

59

14

9

81.1

22

le

Ille

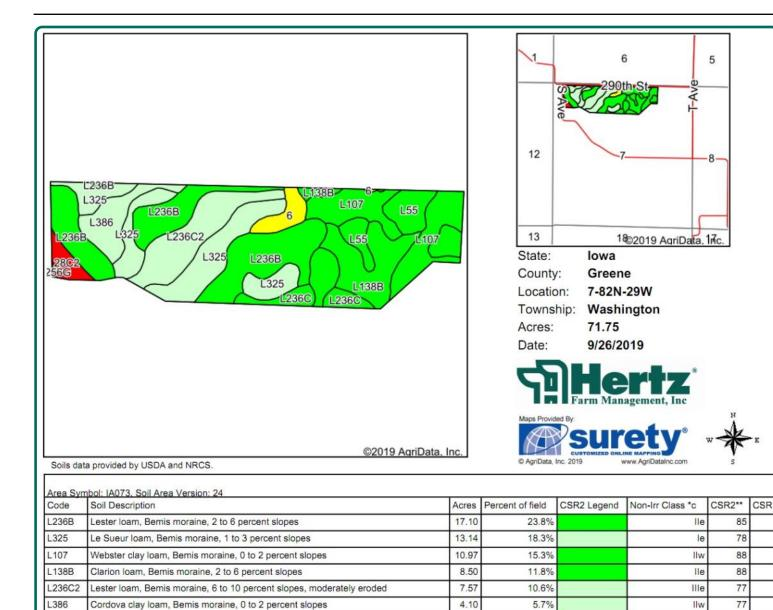
Illw

IVe

VIIe

Weighted Average

71.75 FSA/Eff. Crop Acres



The information gathered for this brochure is from sources deemed reliable, but cannot be guaranteed by Hertz Real Estate Services or its staff. All acres are considered more or less, unless otherwise stated. All property boundaries are approximate.

4.08

2.60

2.08

1.50

0.11

5.7%

3.6%

2.9%

2.1%

0.2%

Nicollet loam, 1 to 3 percent slopes

Lester loam, Bemis moraine, 6 to 10 percent slopes

Dickman fine sandy loam, 5 to 9 percent slopes, moderately eroded

Lester-Belview complex, Bemis moraine, 22 to 40 percent slopes

Okoboji silty clay loam, 0 to 1 percent slopes

L55

L236C


28C2

L256G



# **Property Photos**

#### Northwest Looking Southeast



#### South Looking North Across Pond





### **Make the Most of Your Farmland Investment**

- Real Estate Sales and Auctions
- Professional Buyer Representation
- Professional Farm Management
- Certified Farm Appraisals