


Land For Sale

ACREAGE:

LOCATION:

18.00 Acres, m/l

Linn County, IA



Property Key Features

- Attractive Linn County Building Site
- Located on Hard-Surfaced Ivanhoe Road
- Beautiful Mature Timber

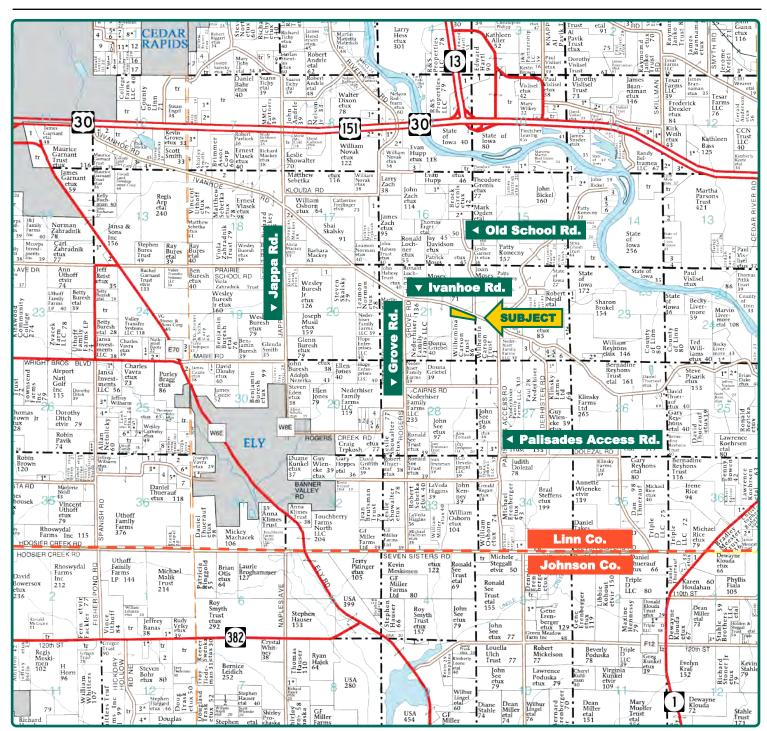
Troy Louwagie, ALC Licensed in IA & IL TroyL@Hertz.ag

319-895-8858 102 Palisades Road & Hwy. 1 Mount Vernon, IA 52314 www.Hertz.ag



Plat Map

Putnam Township, Linn County, IA

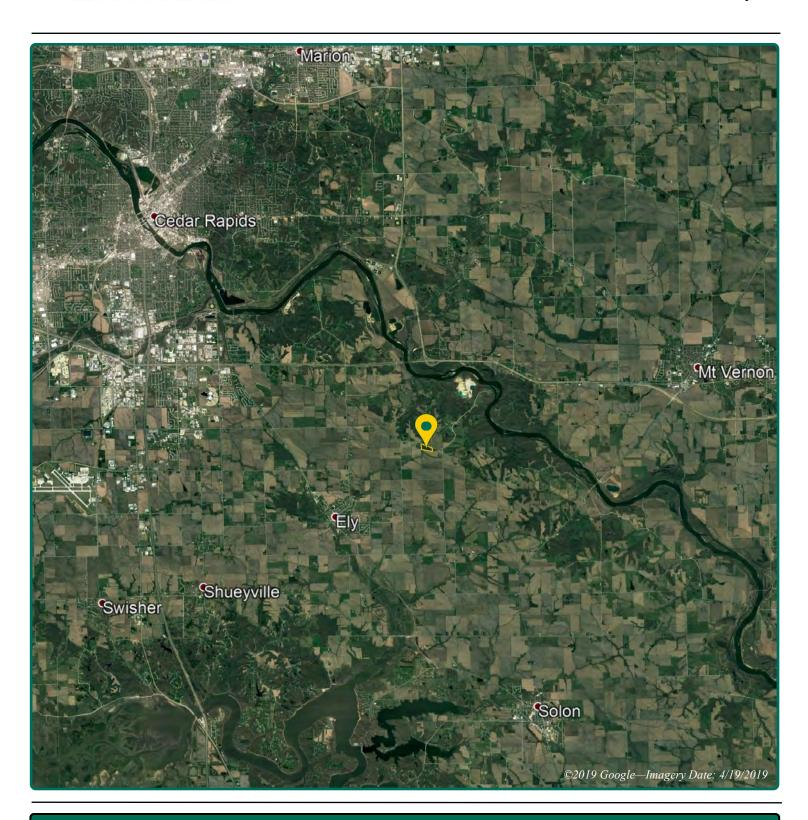


Map reproduced with permission of Farm & Home Publishers, Ltd.



Location Map

18.00 Acres, m/l, Linn County, IA





Aerial Photo

18.00 Acres



Forest Reserve Acres: 18.00

Property Information 18.00 Acres, m/l

Location

From Cedar Rapids-Intersection of Interstate 380 and Highway 30: 4¹/₃ miles east on Highway 30, 1 mile south on Jappa Road and 2¹/₃ miles southeast on Ivanhoe Road. The property is located on the south side of the road.

Legal Description

The North 18 acres of the E½ of the SE¼ of Section 21, Township 82 North, Range 6 West of the 5th P.M., Linn County, Iowa.

Price

Price Reduced!

- \$351,000 \$306,000
- \$19,500/acre \$17,000/acre

Possession

Negotiable

Real Estate Tax

Taxes Payable 2019 - 2020: \$0.00* Net Taxable Acres: 18.0 *The entire farm is currently enrolled in the Forest Reserve Program.

School District

Mount Vernon School District

Land Description

Gently rolling to rolling.

Comments

This is a beautiful potential homesite located along Ivanhoe road. Includes a mixture of mature timber and is located just minutes from downtown Cedar Rapids. Build your dream home on this wooded lot.

The information gathered for this brochure is from sources deemed reliable, but cannot be guaranteed by Hertz Real Estate Services or its staff. All acres are considered more or less, unless otherwise stated. All property boundaries are approximate.



Property Photos









Make the Most of Your Farmland Investment

- Real Estate Sales and Auctions
- Professional Buyer Representation
- Professional Farm Management
- Certified Farm Appraisals