

Land For Sale

ACREAGE:

LOCATION:

61.00 Acres, m/l

Linn County, IA



Property Key Features

- Located East of Bertram, lowa
- Nice, Rolling Linn County Farm
- Potential for Three Building Sites

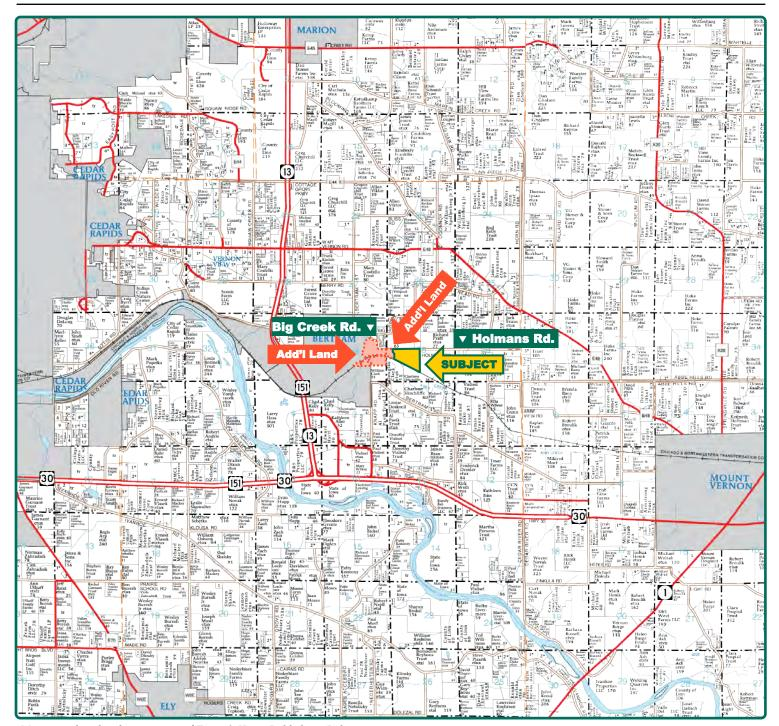
Troy Louwagie, ALC Licensed in IA & IL TroyL@Hertz.ag

319-895-8858 102 Palisades Road & Hwy. 1 Mount Vernon, IA 52314 www.Hertz.ag



Plat Map

Bertram Township, Linn County, IA



 ${\it Map reproduced with permission of Farm \& Home Publishers, Ltd.}$



Aerial Photo

61.00 Acres



FSA/Eff. Crop Acres: 60.41*
Bean Base Acres: 4.42*
Soil Productivity: 46.90 CSR2

*FSA Acres are estimated.

Property Information 61.00 Acres, m/l

Location

From Bertram: East on Big Creek Road, then head south onto Holmans Road. Follow Holmans Road for ½ mile. The property is located on the south side of the road.

Legal Description

That part of the NE¼ of the SW¼ of Section 35, Township 83 North, Range 6 West of the 5th P.M., Linn County, Iowa.

Price & Terms

- \$442,250
- \$7,250/acre
- 10% down upon acceptance of offer; balance due in cash at closing

Possession

Negotiable.

Real Estate Tax

Taxes Payable 2019 - 2020: \$1,250.00* Net Taxable Acres: 60.73* Tax per Net Taxable Acre: \$20.58* *Taxes and Net Taxable Acres are estimated pending survey of property. Linn County Treasurer/Assessor will determine final tax figures.

FSA Data

Part of Farm Number 3885, Tract 1494 FSA/Eff. Crop Acres: 60.41* Bean Base Acres: 4.42* Bean PLC Yield: 28 Bu. *FSA Acres are estimated pending reconstitution of farm by the Linn County FSA office.

Soil Types/Productivity

Primary soils are Fayette, Sattre and Chelsea-Lamont-Fayette. CSR2 on the estimated FSA/Eff. crop acres is 46.90. See soil map for detail.

Land Description

Gently rolling.

Comments

This is a nice Linn County farm located just east of Bertram. Linn County would potentially allow three different homesites on this farm.

Additional Land For Sale

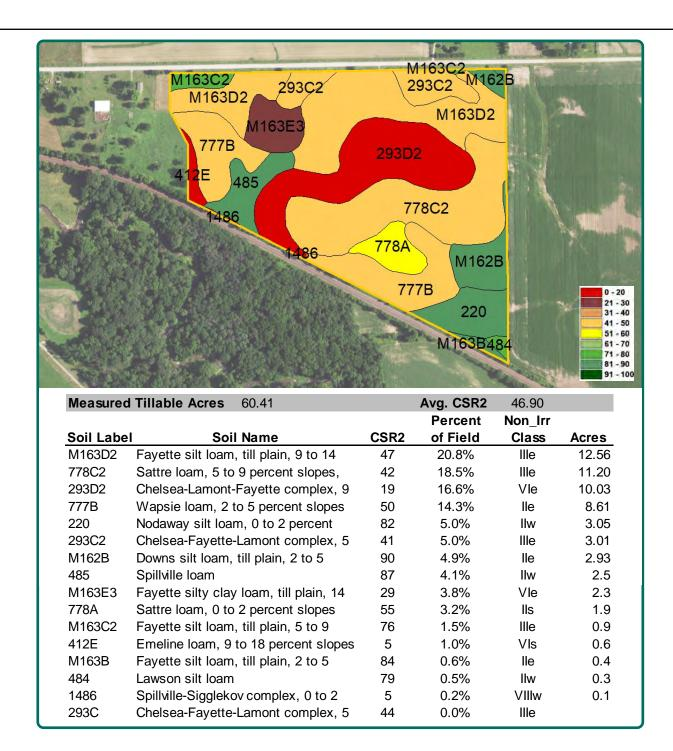
Seller has two additional tracts of land for sale located to the west of this property. See Additional Land Aerial Map.

Troy Louwagie, ALC Licensed in IA & IL TroyL@Hertz.ag



Soil Map

60.41 Est. FSA/Eff. Crop Acres



The information gathered for this brochure is from sources deemed reliable, but cannot be guaranteed by Hertz Real Estate Services, Inc. or its staff. All acres are considered more or less, unless otherwise stated. All property boundaries are approximate. Soil productivity ratings are based on the information currently available in the USDA/NRCS soil survey database. Those numbers are subject to change on an annual basis.



Property Photos

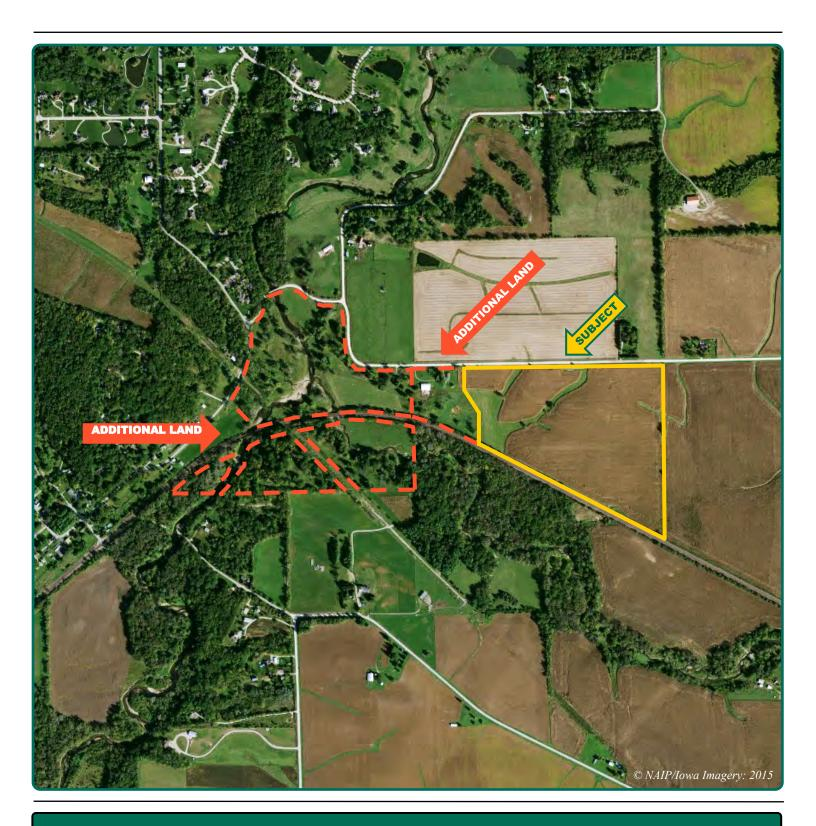








Additional Land Aerial Photo



Troy Louwagie, ALC Licensed in IA & IL TroyL@Hertz.ag

319-895-8858 102 Palisades Road & Hwy. 1 Mount Vernon, IA 52314 www.Hertz.ag