

Land For Sale

ACREAGE:

LOCATION:

137.81 Acres, m/l

Jasper County, IA



Property Key Features

- Approximately Four Miles Northwest of Baxter
- 119.64 FSA/Eff. Crop Acres with a 71.80 CSR2
- Productive Jasper County Farm

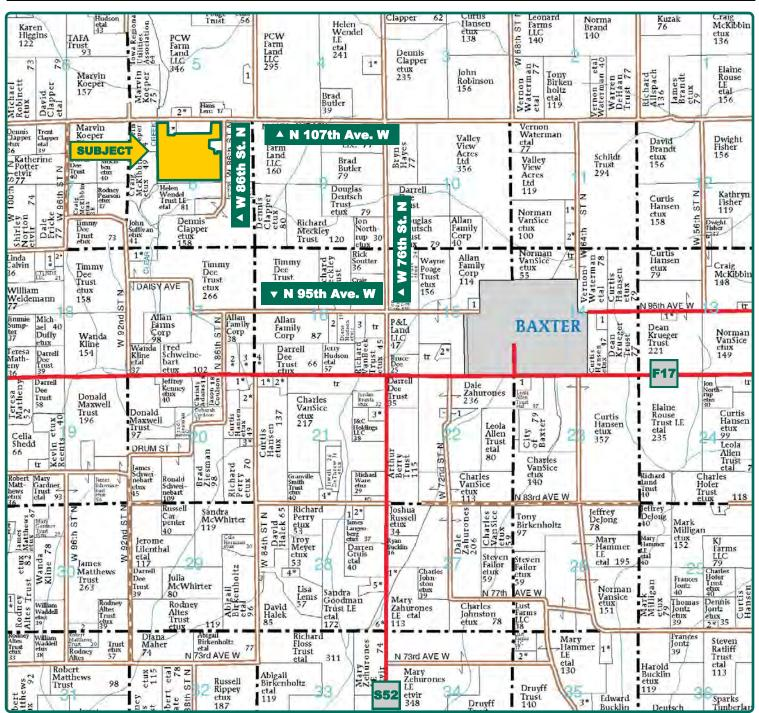
Steve Johnston, AFM Licensed in IA & MO SteveJ@Hertz.ag **515-382-1500** 415 S. 11th Street Nevada, IA 50201 www.**Hertz.ag**

REID: 000-3616-01



Plat Map

Independence Township, Jasper County, IA



Map reproduced with permission of Farm & Home Publishers, Ltd.



Aerial Photo

137.81 Acres, m/l



FSA/Eff. Crop Acres: 119.64*
Corn Base Acres: 82.00*
Bean Base Acres: 23.04*
Soil Productivity: 71.80 CSR2

* Acres are estimated

Property Information 137.81 Acres, m/l

Location

From Baxter: Go west on N 95th Ave. W, then head north on W 76th St. N. Turn West on N 107th Ave. N and go W 86th St. N. Property is on the west side of the road.

Legal Description

E½ NW¼, excluding acreage and parcel site, and W½ NE¼, excluding acreage and parcel, Section 8, Township 81 North, Range 20 West of the 5th P.M. (Independence Township)

Possession

As agreed upon.

Price & Terms

- \$947,443.00
- \$6,875/acre
- 10% down upon acceptance of offer; balance due in cash at closing.

Real Estate Tax

Taxes Payable 2020 - 2021: \$4,740.92* Net Taxable Acres: 137.81* Tax per Net Taxable Acre: \$34.40 *Taxes estimated pending survey of property. Jasper County Assessor will determine final tax figures.

Soil Types/Productivity

Primary soils are Downs, Tama and Ely. CSR2 on the estimated FSA/Eff. crop acres is 71.80. See soil map for detail.

Land Description

Gently to very sloping.

FSA Data

Farm Number 7002, Tract 6723 FSA/Eff. Crop Acres: 119.64* Corn Base Acres: 82.00* Corn PLC Yield: 153 Bu. Bean Base Acres: 23.04* Bean PLC Yield: 50 Bu. *Acres are estimated pending reconstitution of farm by the Jasper County FSA office.

Drainage

Natural, plus some tile. Contact agent for

Water & Well Information

None known.

Comments

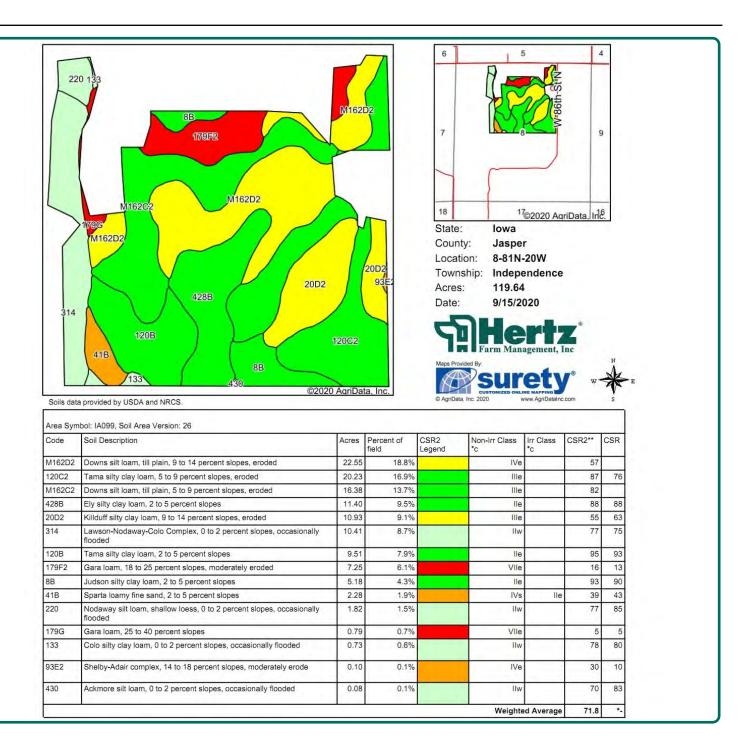
Seller is a licensed real estate salesperson in Iowa and Missouri.

Steve Johnston, AFM Licensed in IA & MO SteveJ@Hertz.ag **515-382-1500** 415 S. 11th Street Nevada, IA 50201 www.Hertz.ag



Soil Map

119.64 Estimated FSA/Eff. Crop Acres

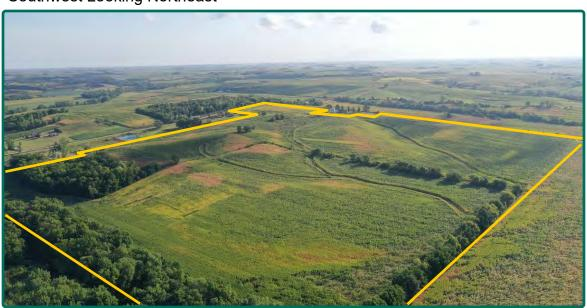


The information gathered for this brochure is from sources deemed reliable, but cannot be guaranteed by Hertz Real Estate Services or its staff. All acres are considered more or less, unless otherwise stated. All property boundaries are approximate. Soil productivity ratings are based on the information currently available in the USDA/NRCS soil survey database. Those numbers are subject to change on an annual basis.



Property Photos

Southwest Looking Northeast



Middle Looking Southwest





Make the Most of Your Farmland Investment

- Real Estate Sales and Auctions
- Professional Buyer Representation
- Professional Farm Management
- Certified Farm Appraisals